

22 Site compatibility certificates and conditions for affordable rental housing

22.1 Is Council aware of a current site compatibility certificate under State Environmental Planning Policy (Housing) 2021, or a former site compatibility certificate, in relation to proposed development on the land?

No.

22.2 Has Council granted a development consent in respect of the land which includes a condition of consent that sets out any terms of a kind referred to in Chapter 2, Part 2, Division 1 or 5, clause 21(1) or 40(1) of State Environmental Planning Policy (Housing) 2021?

No.

22.3 Has Council granted a development consent in respect of the land which includes any conditions of consent of a kind referred to in clause 17(1) or 38(1) of State Environmental Planning Policy (Affordable Rental Housing) 2009?

No.

Note: former site compatibility certificate means a site compatibility certificate issued under State Environmental Planning Policy (Affordable Rental Housing) 2009.

23 Water or sewerage services

Have water or sewerage services been provided to the land, or are water or sewerage services to be provided to the land, under the Water Industry Competition Act 2006?

No.

Note: A public water utility may not be the provider of some or all of the services to the land. If a water or sewerage service is provided to the land by a licensee under the *Water Industry Competition Act* 2006, a contract for the service will be deemed to have been entered into between the licensee and the owner of the land. A register relating to approvals and licences necessary for the provision of water or sewerage services under the *Water Industry Competition Act* 2006 is maintained by the Independent Pricing and Regulatory Tribunal and provides information about the areas serviced, or to be serviced, under that Act. Purchasers should check the register to understand who will service the property. Outstanding charges for water or sewerage services provided under the *Water Industry Competition Act* 2006 become the responsibility of the purchaser.

Page 12 of 32 PC2178/24



Additional Matters

Certain prescribed matters under Section 59(2) of the Contaminated Land Management Act 1997 (CLMA1997).

- a) Is the land significantly contaminated land within the meaning of the CLMA 1997?
 No.
- Is the land subject to a management order within the meaning of the CLMA 1997?
 No.
- Is the land subject to an approved voluntary management proposal within the meaning of the CLMA 1997?
 No.
- d) Is the land subject to an ongoing maintenance order within the meaning of the CLMA 1997?
 No.
- e) Is the land subject to a site audit statement within the meaning of the CLMA 1997?
 No.

Information pursuant to Section 10.7(5) of the Act

Applicants are advised that Council does not accept any liability in respect of any advice provided under the heading 'Development Consent'.

Preservation of trees and vegetation

The Hawkesbury Local Environmental Plan 2012, State Environmental Planning Policy (Precincts - Central River City) 2021, State Environmental Planning Policy (Biodiversity and Conservation) 2021 and the Hawkesbury Development Control Plan 2002 contain provisions which relate to the preservation of trees and vegetation throughout the local government area.

Development Consent

Has a development consent which applies to the subject land been issued within the past five years? If a development consent has been issued within the past five years, reference should be made to Section 4.53 of the *Environmental Planning and Assessment Act 1979* to determine whether or not the consent has lapsed.

No.

Enquiries

For any enquiries please contact Customer Service on the number below.

Lachlan Mackenzie

Authorised Officer | Hawkesbury City Council

(02) 4560 4444

Page 13 of 32 PC2178/24



Land Use Table Annexure

Hawkesbury Local Environment Plan 2012

Land Use Table

Note: A type of development referred to in the Land Use Table is a reference to that type of development only to the extent it is not regulated by an applicable State Environmental Planning Policy. Please refer to the State Environmental Planning Policies (SEPPs) listed in Question 1.1 of the Planning Certificate to determine if additional permissibility's or prohibitions apply to development under these Policies.

Zone RU1 Primary Production

1. Objectives of zone

- To encourage sustainable primary industry production by maintaining and enhancing the natural resource base.
- To encourage diversity in primary industry enterprises and systems appropriate for the area.
- To minimise the fragmentation and alienation of resource lands.
- To minimise conflict between land uses within this zone and land uses within adjoining zones.
- To encourage agricultural activities that do not rely on highly fertile land.
- To ensure that development occurs in a way that does not have a significant adverse effect on water catchments, including surface and groundwater quality and flows, land surface conditions and important ecosystems such as waterways.
- To promote the conservation and enhancement of local native vegetation including the habitat of threatened species, populations and ecological communities by encouraging development to occur in areas already cleared of vegetation.
- To ensure that development retains or enhances existing landscape values including a distinctive agricultural component.
- To ensure that development does not detract from the existing rural character or create unreasonable demands for the provision or extension of public amenities and services.

2. Permitted without consent

Environmental protection works; Extensive agriculture; Home occupations.

3. Permitted with consent

Animal boarding or training establishments; Aquaculture; Boarding houses; Boat sheds; Building identification signs; Business identification signs; Camping grounds; Caravan parks; Cemeteries; Centrebased child care facilities; Charter and tourism boating facilities; Community facilities; Correctional centres; Crematoria; Dual occupancies (attached); Dwelling houses; Eco-tourist facilities; Educational establishments; Entertainment facilities; Environmental facilities; Extractive industries; Farm buildings; Flood mitigation works; Food and drink premises; Forestry; Funeral homes; Health consulting rooms; Helipads; Heliports; Home-based child care; Home industries; Hospitals; Intensive livestock agriculture; Intensive plant agriculture; Jetties; Landscaping material supplies; Moorings; Open cut mining; Places of public worship; Plant nurseries; Public administration buildings; Recreation areas; Recreation facilities (indoor); Recreation facilities (outdoor); Registered clubs; Respite day care centres; Roads; Roadside stalls; Rural industries; Rural supplies; Rural workers' dwellings; Tourist and visitor accommodation; Truck depots; Veterinary hospitals; Water recreation structures; Water storage facilities.

4. Prohibited

Any development not specified in item 2 or 3.

Zone RU2 Rural Landscape

Page 14 of 32 Annexure

Print Date: 22 April 2024, 3:12 PM



1. Objectives of zone

- To encourage sustainable primary industry production by maintaining and enhancing the natural resource base.
- To maintain the rural landscape character of the land.
- To provide for a range of compatible land uses, including extensive agriculture.
- To minimise the fragmentation and alienation of resource lands.
- To minimise conflict between land uses in the zone and land uses in adjoining zones.
- To ensure that development occurs in a way that does not have a significant adverse effect on water catchments, including surface and groundwater quality and flows, land surface conditions and important ecosystems such as waterways.
- To ensure that development retains or enhances existing landscape values including a distinctive agricultural component.
- To preserve the river valley systems, scenic corridors, wooded ridges, escarpments, environmentally sensitive areas and other features of scenic quality.
- To ensure that development does not detract from the existing rural character or create unreasonable demands for the provision or extension of public amenities and services.

2. Permitted without consent

Environmental protection works; Extensive agriculture; Home occupations.

3. Permitted with consent

Agriculture; Animal boarding or training establishments; Aquaculture; Bed and breakfast accommodation; Boat sheds; Building identification signs; Business identification signs; Cemeteries; Charter and tourism boating facilities; Crematoria; Dual occupancies (attached); Dwelling houses; Eco-tourist facilities; Educational establishments; Entertainment facilities; Environmental facilities; Farm buildings; Farm stay accommodation; Flood mitigation works; Forestry; Funeral homes; Helipads; Home-based child care; Home industries; Jetties; Landscaping material supplies; Moorings; Places of public worship; Plant nurseries; Recreation areas; Restaurants or cafes; Roads; Roadside stalls; Rural industries; Rural supplies; Rural workers' dwellings; Veterinary hospitals; Water recreation structures; Water storage facilities.

4. Prohibited

Any development not specified in item 2 or 3.

Zone RU4 Primary Production Small Lots

1. Objectives of zone

- To enable sustainable primary industry and other compatible land uses.
- To encourage and promote diversity and employment opportunities in relation to primary industry enterprises, particularly those that require smaller lots or that are more intensive in nature.
- To minimise conflict between land uses within this zone and land uses within adjoining zones.
- To ensure that development occurs in a way that does not have a significant adverse effect on water catchments, including surface and groundwater quality and flows, land surface conditions and important ecosystems such as waterways.

2. Permitted without consent

Environmental protection works; Extensive agriculture; Home occupations.

3. Permitted with consent

Animal boarding or training establishments; Aquaculture; Boarding houses; Boat sheds; Building identification signs; Business identification signs; Camping grounds; Caravan parks; Cemeteries; Centrebased child care facilities; Charter and tourism boating facilities; Community facilities; Dual occupancies (attached); Dwelling houses; Eco-tourist facilities; Educational establishments; Entertainment facilities; Environmental facilities; Farm buildings; Flood mitigation works; Food and drink premises; Home-based

Page 15 of 32 PC2178/24



child care; Home industries; Intensive livestock agriculture; Intensive plant agriculture; Jetties; Landscaping material supplies; Moorings; Places of public worship; Plant nurseries; Public administration buildings; Recreation areas; Recreation facilities (indoor); Recreation facilities (outdoor); Registered clubs; Respite day care centres; Roads; Roadside stalls; Rural supplies; Rural workers' dwellings; Tourist and visitor accommodation; Veterinary hospitals; Water recreation structures; Water storage facilities.

4. Prohibited

Any development not specified in item 2 or 3.

Zone RU5 Village

1. Objectives of zone

- To provide for a range of land uses, services and facilities that are associated with a rural village.
- To maintain the rural character of the village and ensure buildings and works are designed to be in sympathy with the character of the village.
- To protect hilltops, ridge lines, river valleys, rural landscape and other local features of scenic significance.
- To ensure that development does not detract from the existing rural character or create unreasonable demands for the provision or extension of public amenities and services.

2. Permitted without consent

Environmental protection works; Home occupations.

3. Permitted with consent

Boarding houses; Boat sheds; Building identification signs; Business identification signs; Camping grounds; Caravan parks; Centre-based child care facilities; Community facilities; Dual occupancies (attached); Dwelling houses; Eco-tourist facilities; Educational establishments; Entertainment facilities; Environmental facilities; Flood mitigation works; Food and drink premises; Home-based child care; Home industries; Jetties; Landscaping material supplies; Moorings; Neighbourhood shops; Oyster aquaculture; Places of public worship; Plant nurseries; Public administration buildings; Recreation areas; Recreation facilities (indoor); Recreation facilities (outdoor); Registered clubs; Respite day care centres; Roads; Roadside stalls; Rural supplies; Schools; Tank-based aquaculture; Tourist and visitor accommodation; Veterinary hospitals; Water recreation structures; Water storage facilities.

4. Prohibited

Any development not specified in item 2 or 3.

Zone R1 General Residential

1. Objectives of zone

- To provide for the housing needs of the community.
- To provide for a variety of housing types and densities.
- To enable other land uses that provide facilities or services to meet the day to day needs of residents.

2. Permitted without consent

Environmental protection works; Home occupations.

3. Permitted with consent

Animal boarding or training establishments; Attached dwellings; Boarding houses; Building identification signs; Business identification signs; Camping grounds; Caravan parks; Centre-based child care facilities; Community facilities; Dwelling houses; Eco-tourist facilities; Educational establishments; Environmental facilities; Exhibition homes; Flood mitigation works; Group homes; Home-based child care; Home industries;

Page 16 of 32 PC2178/24



Hostels; Multi dwelling housing; Neighbourhood shops; Oyster aquaculture; Places of public worship; Pondbased aquaculture; Public administration buildings; Recreation areas; Recreation facilities (indoor); Recreation facilities (outdoor); Registered clubs; Residential accommodation; Residential flat buildings; Respite day care centres; Roads; Semi-detached dwellings; Seniors housing; Shop top housing; Tankbased aquaculture; Tourist and visitor accommodation; Veterinary hospitals; Water storage facilities.

4. Prohibited

Rural workers' dwellings; Any other development not specified in item 2 or 3.

Zone R2 Low Density Residential

1. Objectives of zone

- To provide for the housing needs of the community within a low density residential environment.
- To enable other land uses that provide facilities or services to meet the day to day needs of residents.
- To protect the character of traditional residential development and streetscapes.
- To ensure that new development retains and enhances that character.
- To ensure that development is sympathetic to the natural environment and ecological processes of the area.
- To enable development for purposes other than residential only if it is compatible with the character of the living area and has a domestic scale.
- To ensure that water supply and sewage disposal on each resultant lot of a subdivision is provided to the satisfaction of the Council.
- To ensure that development does not create unreasonable demands for the provision or extension of public amenities or services.

2. Permitted without consent

Environmental protection works; Home occupations.

3. Permitted with consent

Animal boarding or training establishments; Boarding houses; Building identification signs; Business identification signs; Camping grounds; Caravan parks; Centre-based child care facilities; Community facilities; Dwelling houses; Eco-tourist facilities; Educational establishments; Environmental facilities; Exhibition homes; Exhibition villages; Extensive agriculture; Farm buildings; Flood mitigation works; Group homes; Health consulting rooms; Home-based child care; Home industries; Hospitals; Neighbourhood shops; Oyster aquaculture; Places of public worship; Pond-based aquaculture; Public administration buildings; Recreation areas; Recreation facilities (indoor); Recreation facilities (outdoor); Registered clubs; Respite day care centres; Roads; Tank-based aquaculture; Tourist and visitor accommodation; Veterinary hospitals; Water storage facilities.

4. Prohibited

Any development not specified in item 2 or 3.

Zone R3 Medium Density Residential

1. Objectives of zone

- To provide for the housing needs of the community within a medium density residential environment.
- To provide a variety of housing types within a medium density residential environment.
- To enable other land uses that provide facilities or services to meet the day to day needs of residents.
- To provide a wide range of housing choices in close proximity to commercial centres and railway stations.
- To ensure that development is sympathetic to the natural amenity and ecological processes of the area
- To ensure that development does not create unreasonable demands for the provision or extension of public amenities or services.

Page 17 of 32 PC2178/24



2. Permitted without consent

Environmental protection works; Home occupations.

3. Permitted with consent

Animal boarding or training establishments; Attached dwellings; Boarding houses; Building identification signs; Business identification signs; Camping grounds; Caravan parks; Centre-based child care facilities; Community facilities; Dual occupancies; Dwelling houses; Eco-tourist facilities; Educational establishments; Environmental facilities; Exhibition homes; Exhibition villages; Flood mitigation works; Group homes; Homebased child care; Home industries; Hostels; Multi dwelling housing; Neighbourhood shops; Oyster aquaculture; Places of public worship; Public administration buildings; Recreation areas; Recreation facilities (indoor); Recreation facilities (outdoor); Registered clubs; Respite day care centres; Roads; Semi-detached dwellings; Seniors housing; Tank-based aquaculture; Tourist and visitor accommodation; Veterinary hospitals; Water storage facilities.

4. Prohibited

Any development not specified in item 2 or 3.

Zone R5 Large Lot Residential

1. Objectives of zone

- To provide residential housing in a rural setting while preserving, and minimising impacts on, environmentally sensitive locations and scenic quality.
- To ensure that large residential lots do not hinder the proper and orderly development of urban areas in the future.
- To ensure that development in the area does not unreasonably increase the demand for public services or public facilities.
- To minimise conflict between land uses within this zone and land uses within adjoining zones.
- To provide primarily for low density residential housing and associated facilities.

2. Permitted without consent

Environmental protection works; Home occupations.

3. Permitted with consent

Animal boarding or training establishments; Building identification signs; Business identification signs; Camping grounds; Caravan parks; Centre-based child care facilities; Community facilities; Dwelling houses; Eco-tourist facilities; Educational establishments; Entertainment facilities; Environmental facilities; Exhibition homes; Exhibition villages; Extensive agriculture; Farm buildings; Flood mitigation works; Home-based child care; Home industries; Oyster aquaculture; Places of public worship; Pond-based aquaculture; Public administration buildings; Recreation areas; Recreation facilities (indoor); Recreation facilities (outdoor); Registered clubs; Respite day care centres; Roads; Tank-based aquaculture; Tourist and visitor accommodation; Veterinary hospitals; Water storage facilities.

4. Prohibited

Any development not specified in item 2 or 3.

Zone E1 Local Centre

1. Objectives of zone

- To provide a range of retail, business and community uses that serve the needs of people who live in, work in or visit the area.
- To encourage investment in local commercial development that generates employment opportunities

Page 18 of 32 PC2178/24



- and economic growth.
- To enable residential development that contributes to a vibrant and active local centre and is consistent with the Council's strategic planning for residential development in the area.
- To encourage business, retail, community and other non-residential land uses on the ground floor of buildings.
- To ensure the scale and type of development is compatible with the character and amenity of the area.

2. Permitted without consent

Environmental protection works; Home occupations.

3. Permitted with consent

Amusement centres; Artisan food and drink industries; Boarding houses; Centre-based child care facilities; Commercial premises; Community facilities; Entertainment facilities; Function centres; Home industries; Hotel or motel accommodation; Information and education facilities; Local distribution premises; Medical centres; Oyster aquaculture; Places of public worship; Public administration buildings; Recreation facilities (indoor); Respite day care centres; Service stations; Shop top housing; Tank-based aquaculture; Veterinary hospitals; Warehouse or distribution centres; Any other development not specified in item 2 or 4.

4. Prohibited

Airports; Airstrips; Boat building and repair facilities; Boat sheds; Cemeteries; Charter and tourism boating facilities; Correctional centres; Crematoria; Depots; Extensive agriculture; Extractive industries; Farm buildings; Forestry; Freight transport facilities; Heavy industrial storage establishments; Home occupations (sex services); Hostels; Industrial retail outlets; Industries; Intensive livestock agriculture; Intensive plant agriculture; Jetties; Marinas; Moorings; Open cut mining; Recreation facilities (major); Research stations; Resource recovery facilities; Rural industries; Rural workers' dwellings; Sewerage systems; Storage premises; Transport depots; Truck depots; Vehicle body repair workshops; Waste disposal facilities; Water recreation structures.

Zone E2 Commercial Centre

1. Objectives of zone

- To strengthen the role of the commercial centre as the centre of business, retail, community and cultural activity.
- To encourage investment in commercial development that generates employment opportunities and economic growth.
- To encourage development that has a high level of accessibility and amenity, particularly for pedestrians.
- To enable residential development only if it is consistent with the Council's strategic planning for residential development in the area.
- To ensure that new development provides diverse and active street frontages to attract pedestrian traffic and to contribute to vibrant, diverse and functional streets and public spaces.

2. Permitted without consent

Environmental protection works; Home occupations.

3. Permitted with consent

Amusement centres; Artisan food and drink industries; Backpackers' accommodation; Centre-based child care facilities; Commercial premises; Community facilities; Entertainment facilities; Function centres; Home industries; Hotel or motel accommodation; Information and education facilities; Local distribution premises; Medical centres; Mortuaries; Oyster aquaculture; Passenger transport facilities; Places of public worship; Recreation areas; Recreation facilities (indoor); Recreation facilities (outdoor); Registered clubs; Respite day care centres; Restricted premises; Tank-based aquaculture; Vehicle repair stations; Veterinary hospitals; Any other development not specified in item 2 or 4.

Page 19 of 32 PC2178/24



4. Prohibited

Airports; Airstrips; Boat building and repair facilities; Boat sheds; Cemeteries; Charter and tourism boating facilities; Correctional centres; Crematoria; Depots; Extensive agriculture; Extractive industries; Farm buildings; Forestry; Freight transport facilities; Heavy industrial storage establishments; Home occupations (sex services); Hostels; Industrial retail outlets; Industries; Intensive livestock agriculture; Intensive plant agriculture; Jetties; Marinas; Moorings; Open cut mining; Pond-based aquaculture; Recreation facilities (major); Research stations; Resource recovery facilities; Rural industries; Rural workers' dwellings; Sewerage systems; Storage premises; Transport depots; Truck depots; Vehicle body repair workshops; Waste disposal facilities; Water recreation structures Zone.

Zone E3 Productivity Support

1. Objectives of zone

- To provide a range of facilities and services, light industries, warehouses and offices.
- To provide for land uses that are compatible with, but do not compete with, land uses in surrounding local and commercial centres.
- To maintain the economic viability of local and commercial centres by limiting certain retail and commercial activity.
- To provide for land uses that meet the needs of the community, businesses and industries but that are not suited to locations in other employment zones.
- To provide opportunities for new and emerging light industries.
- To enable other land uses that provide facilities and services to meet the day to day needs of workers, to sell goods of a large size, weight or quantity or to sell goods manufactured on-site.

2. Permitted without consent

Environmental protection works; Home occupations.

3. Permitted with consent

Animal boarding or training establishments; Boat building and repair facilities; Business premises; Centrebased child care facilities; Community facilities; Depots; Function centres; Garden centres; Hardware and building supplies; Hotel or motel accommodation; Industrial retail outlets; Industrial training facilities; Information and education facilities; Landscaping material supplies; Light industries; Local distribution premises; Markets; Mortuaries; Neighbourhood shops; Office premises; Oyster aquaculture; Passenger transport facilities; Places of public worship; Plant nurseries; Recreation areas; Recreation facilities (indoor); Recreation facilities (major); Recreation facilities (outdoor); Research stations; Respite day care centres; Rural supplies; Service stations; Specialised retail premises; Storage premises; Take away food and drink premises; Tank-based aquaculture; Timber yards; Vehicle body repair workshops; Vehicle repair stations; Vehicle sales or hire premises; Veterinary hospitals; Warehouse or distribution centres; Wholesale supplies; Any other development not specified in item 2 or 4.

4. Prohibited

Airports; Airstrips; Amusement centres; Boat sheds; Camping grounds; Car parks; Caravan parks; Cellar door premises; Cemeteries; Charter and tourism boating facilities; Correctional centres; Crematoria; Exhibition homes; Exhibition villages; Extensive agriculture; Extractive industries; Farm buildings; Forestry; Freight transport facilities; General industries; Heavy industrial storage establishments; Heavy industries; Highway service centres; Home-based child care; Home businesses; Home occupations (sex services); Intensive livestock agriculture; Intensive plant agriculture; Jetties; Kiosks; Marinas; Moorings; Open cut mining; Residential accommodation; Resource recovery facilities; Restricted premises; Roadside stalls; Rural industries; Sewerage systems; Sex services premises; Shops; Tourist and visitor accommodation; Transport depots; Waste disposal facilities; Water recreation structures; Water storage facilities; Water treatment facilities.

Zone E4 General Industrial

Page 20 of 32 PC2178/24



1. Objectives of zone

- To provide a range of industrial, warehouse, logistics and related land uses.
- To ensure the efficient and viable use of land for industrial uses.
- To minimise any adverse effect of industry on other land uses.
- To encourage employment opportunities.
- To enable limited non-industrial land uses that provide facilities and services to meet the needs of businesses and workers.

2. Permitted without consent

Environmental protection works; Home occupations.

3. Permitted with consent

Depots; Freight transport facilities; Funeral homes; Garden centres; General industries; Goods repair and reuse premises; Hardware and building supplies; Industrial retail outlets; Industrial training facilities; Light industries; Local distribution premises; Neighbourhood shops; Oyster aquaculture; Take away food and drink premises; Tank-based aquaculture; Warehouse or distribution centres; Any other development not specified in item 2 or 4.

4. Prohibited

Airports; Airstrips; Amusement centres; Boat sheds; Business premises; Camping grounds; Car parks; Caravan parks; Cellar door premises; Cemeteries; Charter and tourism boating facilities; Educational establishments; Exhibition homes; Exhibition villages; Farm buildings; Forestry; Hazardous storage establishments; Highway service centres; Home-based child care; Home businesses; Home occupations (sex services); Intensive livestock agriculture; Intensive plant agriculture; Jetties; Kiosks; Marinas; Markets; Moorings; Offensive storage establishments; Office premises; Recreation facilities (major); Research stations; Residential accommodation; Restricted premises; Roadside stalls; Sex services premises; Shops; Specialised retail premises; Tourist and visitor accommodation; Water recreation structures.

Zone SP1 Special Activities

1. Objectives of zone

- To provide for special land uses that are not provided for in other zones.
- To provide for sites with special natural characteristics that are not provided for in other zones.
- To facilitate development that is in keeping with the special characteristics of the site or its existing or intended special use, and that minimises any adverse impacts on surrounding land.

2. Permitted without consent

Environmental protection works; Home occupations.

3. Permitted with consent

Aquaculture; Roads; The purpose shown on the Land Zoning Map, including any development that is ordinarily incidental or ancillary to development for that purpose.

4. Prohibited

Any development not specified in item 2 or 3.

Zone SP2 Infrastructure

1. Objectives of zone

- To provide for infrastructure and related uses.
- To prevent development that is not compatible with or that may detract from the provision of

Page 21 of 32 PC2178/24



infrastructure.

2. Permitted without consent

Environmental protection works; Home occupations.

3. Permitted with consent

Aquaculture; Community facilities; Public administration buildings; Roads; The purpose shown on the Land Zoning Map, including any development that is ordinarily incidental or ancillary to development for that purpose.

4. Prohibited

Any development not specified in item 2 or 3.

Zone RE1 Public Recreation

1. Objectives of zone

- To enable land to be used for public open space or recreational purposes.
- To provide a range of recreational settings and activities and compatible land uses.
- To protect and enhance the natural environment for recreational purposes.
- To protect and enhance the natural environment for environmental purposes.
- To restrict development on land required for future open space purposes.

2. Permitted without consent

Environmental protection works.

3. Permitted with consent

Aquaculture; Boat sheds; Centre-based child care facilities; Charter and tourism boating facilities; Community facilities; Environmental facilities; Extensive agriculture; Farm buildings; Flood mitigation works; Food and drink premises; Forestry; Helipads; Information and education facilities; Jetties; Kiosks; Markets; Moorings; Public administration buildings; Recreation areas; Recreation facilities (indoor); Recreation facilities (outdoor); Respite day care centres; Roads; Signage; Water recreation structures; Water storage facilities.

4. Prohibited

Any development not specified in item 2 or 3.

Zone RE2 Private Recreation

1. Objectives of zone

- To enable land to be used for private open space or recreational purposes.
- To provide a range of recreational settings and activities and compatible land uses.
- To protect and enhance the natural environment for recreational purposes.

2. Permitted without consent

Environmental protection works.

3. Permitted with consent

Aquaculture; Boat sheds; Centre-based child care facilities; Charter and tourism boating facilities; Community facilities; Environmental facilities; Extensive agriculture; Farm buildings; Flood mitigation works; Food and drink premises; Helipads; Information and education facilities; Jetties; Kiosks; Markets; Moorings;

Page 22 of 32 PC2178/24



Recreation areas; Recreation facilities (indoor); Recreation facilities (major); Recreation facilities (outdoor); Registered clubs; Respite day care centres; Roads; Signage; Water recreation structures; Water storage facilities.

4. Prohibited

Any development not specified in item 2 or 3.

Zone C1 National Parks and Nature Reserves

1. Objectives of zone

- To enable the management and appropriate use of land that is reserved under the *National Parks and Wildlife Act 1974* or that is acquired under Part 11 of that Act.
- To enable uses authorised under the National Parks and Wildlife Act 1974.
- To identify land that is to be reserved under the *National Parks and Wildlife Act 1974* and to protect the environmental significance of that land.

2 Permitted without consent

Uses authorised under the National Parks and Wildlife Act 1974.

3. Permitted with consent

Nil.

4. Prohibited

Any development not specified in item 2 or 3.

Zone C2 Environmental Conservation

1. Objectives of zone

- To protect, manage and restore areas of high ecological, scientific, cultural or aesthetic values.
- To prevent development that could destroy, damage or otherwise have an adverse effect on those values.
- To protect wetland areas from development that could adversely affect their preservation and conservation.
- To preserve wetland areas as habitats for indigenous and migratory wildlife.

2. Permitted without consent

Nil.

3. Permitted with consent

Environmental facilities; Environmental protection works; Flood mitigation works; Oyster aquaculture Recreation areas; Roads; Water storage facilities.

4. Prohibited

Business premises; Hotel or motel accommodation; Industries; Multi dwelling housing; Pond-based aquaculture; Recreation facilities (major); Residential flat buildings; Restricted premises; Retail premises; Seniors housing; Service stations; Tank-based aquaculture; Warehouse or distribution centres; Any other development not specified in item 2 or 3.

Zone C3 Environmental Management

1. Objectives of zone

Page 23 of 32 PC2178/24



- To protect, manage and restore areas with special ecological, scientific, cultural or aesthetic values.
- To provide for a limited range of development that does not have an adverse effect on those values.
- To protect varieties of wildlife and their associated habitats and corridors.
- To retain the visual and scenic qualities of the escarpment ridges and foot slopes.
- To ensure that development occurs in a way that does not have a significant adverse effect on water catchments, including surface and groundwater quality and flows, land surface conditions and important ecosystems such as waterways.

2. Permitted without consent

Environmental protection works; Home occupations.

3. Permitted with consent

Building identification signs; Business identification signs; Camping grounds; Caravan parks; Centre-based child care facilities; Community facilities; Correctional centres; Dual occupancies (attached); Dwelling houses; Eco-tourist facilities; Educational establishments; Entertainment facilities; Environmental facilities; Extensive agriculture; Farm buildings; Flood mitigation works; Health consulting rooms; Helipads; Homebased child care; Home industries; Hospitals; Oyster aquaculture; Places of public worship; Pond-based aquaculture; Public administration buildings; Recreation areas; Recreation facilities (indoor); Recreation facilities (outdoor); Registered clubs; Respite day care centres; Roads; Roadside stalls; Tank-based aquaculture; Tourist and visitor accommodation; Veterinary hospitals; Water storage facilities.

4. Prohibited

Industries; Multi dwelling housing; Residential flat buildings; Retail premises; Seniors housing; Service stations; Warehouse or distribution centres; Any other development not specified in item 2 or 3.

Zone C4 Environmental Living

1. Objectives of zone

- To provide for low-impact residential development in areas with special ecological, scientific or aesthetic values.
- To ensure that residential development does not have an adverse effect on those values.
- To restrict development on land that is inappropriate for development because of its physical characteristics or bushfire risk.
- To ensure that land uses are compatible with existing infrastructure, services and facilities and with the environmental capabilities of the land.
- To encourage existing sustainable agricultural activities.
- To ensure that development does not create or contribute to rural land use conflicts.
- To promote the conservation and enhancement of local native vegetation, including the habitat of threatened species, populations and ecological communities by encouraging development to occur in areas already cleared of vegetation.
- To ensure that development occurs in a way that does not have a significant adverse effect on water catchments, including surface and groundwater quality and flows, land surface conditions and important ecosystems such as waterways.

2. Permitted without consent

Environmental protection works; Extensive agriculture; Home occupations.

3. Permitted with consent

Animal boarding or training establishments; Boarding houses; Boat sheds; Building identification signs; Business identification signs; Camping grounds; Caravan parks; Centre-based child care facilities; Charter and tourism boating facilities; Community facilities; Dual occupancies (attached); Dwelling houses; Ecotourist facilities; Educational establishments; Entertainment facilities; Environmental facilities; Farm buildings; Flood mitigation works; Food and drink premises; Forestry; Health consulting rooms; Helipads;

Page 24 of 32 PC2178/24



Heliports; Home-based child care; Home industries; Hospitals; Intensive livestock agriculture; Intensive plant agriculture; Jetties; Landscaping material supplies; Moorings; Oyster aquaculture; Passenger transport facilities; Places of public worship; Plant nurseries; Pond-based aquaculture; Public administration buildings; Recreation areas; Recreation facilities (indoor); Recreation facilities (outdoor); Registered clubs; Respite day care centres; Roads; Roadside stalls; Rural supplies; Rural workers' dwellings; Sawmill or log processing works; Stock and sale yards; Tank-based aquaculture; Tourist and visitor accommodation; Transport depots; Truck depots; Veterinary hospitals; Water recreation structures; Water storage facilities.

4. Prohibited

Industries; Service stations; Warehouse or distribution centres; Any other development not specified in item 2 or 3.

Zone W1 Natural Waterways

1. Objectives of zone

- To protect the ecological and scenic values of natural waterways.
- To prevent development that would have an adverse effect on the natural values of waterways in this zone.
- To provide for sustainable fishing industries and recreational fishing.

2. Permitted without consent

Nil.

3. Permitted with consent

Aquaculture; Environmental facilities; Environmental protection works; Flood mitigation works; Jetties; Moorings; Water recreation structures.

4. Prohibited

Business premises; Hotel or motel accommodation; Industries; Multi dwelling housing; Recreation facilities (major); Residential flat buildings; Restricted premises; Retail premises; Seniors housing; Service stations; Warehouse or distribution centres; Any other development not specified in item 2 or 3.

Zone W2 Recreational Waterways

1. Objectives of zone

- To protect the ecological, scenic and recreation values of recreational waterways.
- To allow for water-based recreation and related uses.
- To provide for sustainable fishing industries and recreational fishing.

2 Permitted without consent

Nil.

3. Permitted with consent

Aquaculture; Boat sheds; Building identification signs; Business identification signs; Charter and tourism boating facilities; Environmental facilities; Environmental protection works; Flood mitigation works; Jetties; Kiosks; Marinas; Moorings; Mooring pens; Recreation areas; Recreation facilities (outdoor); Water recreation structures.

4. Prohibited

Industries; Multi dwelling housing; Residential flat buildings; Seniors housing; Warehouse or distribution centres; Any other development not specified in item 2 or 3.

Page 25 of 32 PC2178/24



Note: See Part 2.4 of this certificate for special provisions that may apply to the subject land.

Page 26 of 32 PC2178/24



Land Use Table Annexure Continued

Hawkesbury Local Environment Plan 2012

Additional Permitted Uses

Clause 2.5 Additional permitted uses for particular land

- 1. Development on particular land that is described or referred to in Schedule 1 may be carried out -
 - (a) with development consent, or
 - (b) if the Schedule so provides without development consent,
 - in accordance with the conditions (if any) specified in that Schedule in relation to that development.
- 2. This clause has effect despite anything to the contrary in the Land Use Table or other provision of this Plan.

Schedule 1 Additional permitted uses

- 1 Use of certain land at 15B Racecourse Road, Clarendon
 - (1) This clause applies to land at 15B Racecourse Road, Clarendon, being Lot 2, DP 1110480.
 - (2) Development for the purposes of tourist and visitor accommodation is permitted with consent.
- 2. Use of certain land at 3351 Singleton Road, Colo Heights
 - (1) This clause applies to land at 3351 Singleton Road, Colo Heights, being Lot 69, DP 753774.
 - (2) Development for the purposes of a service station is permitted with consent.
- 3. Use of certain land at 23 Coromandel Road, Ebenezer
 - (1) This clause applies to land at 23 Coromandel Road, Ebenezer, being Lot 1, DP 824014.
 - (2) Development for the purposes of a dwelling house is permitted with consent.
- 4. Use of certain land at part of Hawkesbury River as shown on the Additional Permitted Uses Map
 - (1) This clause applies to land at part of Hawkesbury River identified as "1" on the Additional Permitted Uses Map.
 - (2) Development for the purposes of extractive industry is permitted with consent.
- 5. Repealed 26 April 2023
- 6. Use of certain land at 8 Groves Avenue, Mulgrave
 - (1) This clause applies to land at 8 Groves Avenue, Mulgrave, being Lot 1, DP 1038365.
 - (2) Development for the purposes of shops is permitted with consent.
- 7. Use of certain land at 60 Bells Line of Road, North Richmond
 - (1) This clause applies to land at 60 Bells Line of Road, North Richmond, being Lot 1, DP 783403 (formally known as Lot B, DP 158512).

Page 27 of 32 PC2178/24



(2) Development for the purposes of office premises is permitted with consent.

8. Use of certain land at 81-87 Bells Line Of Road, North Richmond

- (1) This clause applies to land at 81-87 Bells Line Of Road, North Richmond, being Lot 1, DP 834702.
- (2) Development for the purposes of a service station is permitted with consent.

9. Use of certain land at Pitt Town as shown on the Additional Permitted Uses Map

- (1) This clause applies to land at Pitt Town identified as "2" on the Additional Permitted Uses Map
- (2) Development for the purposes of community facilities is permitted with consent.

10. Use of certain land at 87 Windsor Street, Richmond

- (1) This clause applies to land at 87 Windsor Street, Richmond, being Lot 4, DP 507956.
- (2) Development for the purposes of office premises is permitted with consent.

11. Use of certain land at 739 George Street, South Windsor

- (1) This clause applies to land at 739-741 George Street, South Windsor, being Lots 11 and 12, DP 1184975.
- (2) Development for the purposes of a service station is permitted with consent.

12. Use of certain land at 5A Curtis Road, Vineyard

- (1) This clause applies to land at 5A Curtis Road, Vineyard, being Lot 6, DP 270412.
- (2) Development for the purposes of shops is permitted with consent.

13. Use of certain land at 5B Curtis Road, Vineyard

- (1) This clause applies to land at 5B Curtis Road, Vineyard, being SP 73477.
- (2) Development for the purposes of shops is permitted with consent.

14. Use of certain land at 535 Wilberforce Road, Wilberforce

- (1) This clause applies to land at 535 Wilberforce Road, Wilberforce, being Lot 1, DP 846501.
- (2) Development for the purposes of a service station is permitted with consent.

15. Use of certain land at 122-130 Macquarie Street, Windsor

- (1) This clause applies to land at 122-130 Macquarie Street, Windsor, being Lot 381, DP 595952, Lot 380, DP 818974, Lot 1, DP 797152 and Lot 1, DP 613929.
- (2) Development for the purposes of office premises and a medical centre is permitted with consent.

16. Use of certain land at Windsor Downs as shown on the Additional Permitted Uses Map)

- (1) This clause applies to land at Windsor Downs identified as "3" on the Additional Permitted Uses Map
- (2) Development for the purposes of a dual occupancy (attached) is permitted with consent.

17. Use of certain land at 389 Old Hawkesbury Road, Vineyard

Page 28 of 32 PC2178/24

Document Set ID: 8848151 Version: 3, Version Date: 22/04/2024



- (1) This clause applies to land at 389 Old Hawkesbury Road, Vineyard, being part of Lot 53, DP 593354, identified as "4" on the Additional Permitted Uses Map
- (2) Development for the purposes of sawmill or log processing works, timber yards and associated car parking is permitted with consent if the total area of the land on which that development is carried out is not greater than 10,000m2.
- (3) Subclause (2) does not apply to a development application lodged more than 2 years after the commencement of the Hawkesbury Local Environmental Plan 2012 (Amendment No 3)

18. Use of certain land at 541 Windsor Road, Vineyard

- (1) This clause applies to land at 541 Windsor Road, Vineyard, being part of Lot 5, DP 536674, identified as "5" on the Additional Permitted Uses Map
- (2) Development for the purposes of light industries that relate to saw manufacturing and repairs, industrial retail outlets and associated car parking is permitted with consent if the total area of the land on which that development is carried out is not greater than 3,000m2.
- (3) Development consent under subclause (2) must not be granted for the purposes of industrial retail outlets if the total gross floor area of the development is greater than 150m2.
- (4) Subclause (2) does not apply to a development application lodged more than 2 years after the commencement of the Hawkesbury Local Environmental Plan 2012 (Amendment No 3)

19. Use of certain land at 541-547 Windsor Road, Vineyard

- (1) This clause applies to land at 541-547 Windsor Road, Vineyard, being part of Lot 5, DP 536674 and Lots 10 and 11, DP 1080426, identified as "6" on the Additional Permitted Uses Map
- (2) Development for the purposes of hardware and building supplies, vehicle sales or hire premises (but only in relation to the hire of trailers) and associated car parking is permitted with consent if the total area of the land on which that development is carried out is not greater than 5,000m2.
- (2) Development consent under subclause (2) must not be granted -
 - (a) for the purposes of hardware and building supplies if the total gross floor area of the development is greater than 250m2, or
 - (b) for the purposes of vehicle sales or hire premises if the total gross floor area of the development is greater than 325m2.
- (2) Subclause (2) does not apply to a development application lodged more than 2 years after the commencement of the Hawkesbury Local Environmental Plan 2012 (Amendment No 3)

20. Use of certain land at Glossodia

- (1) This clause applies to the part of the land at Glossodia identified as "7" on the Additional Permitted Uses Map that is in Zone R2 Low Density Residential or Zone R5 Large Lot Residential.
- (2) Development for the purposes of a single food and drink premises and associated car parking facilities is permitted with development consent.
- (3) Development consent must not be granted under this clause unless -
 - (a) the development is for the purposes of -
 - (i) a restaurant or cafe, or

Page 29 of 32 PC2178/24



- (ii) a take away food and drink premises, and
- (b) the gross floor area of the food and drink premises will not be more than 200 square metres.

Page 30 of 32 PC2178/24




Flood Awareness - City of Hawkesbury

North Richmond

Please note that there is a risk of flooding above Council's residential floor height control. The table below indicates levels to Australian Height Datum (above sea level) for estimated flooding probabilities and historical flood peaks.

Flood chance of occurrence per year and historical floods



Flood heights obtained from Engineering Studies to Modify Flood Behaviour, September 1997, prepared by Webb, McKeown & Associates Pty Ltd for the Hawkesbury-Nepean Floodplain Management Strategy Steering Committee. Flood heights reproduced in Table: 2.3 Design Flood Levels of the Hawkesbury Floodplain Risk Management Study and Plan, December 2012, prepared by Bewsher Consulting Pty Ltd for Hawkesbury City Council.

Page 31 of 32 Annexure dated January 2016

Document Set ID: 8848151 Version: 3, Version Date: 22/04/2024




Flood Awareness - City of Hawkesbury

Windsor

Please note that there is a risk of flooding above Council's residential floor height control. The table below indicates levels to Australian Height Datum (above sea level) for estimated flooding probabilities and historical flood peaks.

Flood chance of occurrence per year and historical floods



Flood heights obtained from Engineering Studies to Modify Flood Behaviour, September 1997, prepared by Webb, McKeown & Associates Pty Ltd for the Hawkesbury-Nepean Floodplain Management Strategy Steering Committee. Flood heights reproduced in Table: 2.3 Design Flood Levels of the Hawkesbury Floodplain Risk Management Study and Plan, December 2012, prepared by Bewsher Consulting Pty Ltd for Hawkesbury City Council.

Page 32 of 32 Annexure dated January 2016

Print Date: 22 April 2024, 3:12 PM



APPENDIX E PHOTOGRAPHS



CLIENT: Redbank Communities

SITE LOCATION: 322 Grose Vale Road, North Richmond PROJECT NO.: 0484202




PHOTO 1 View of the dam at the southern boundary.



PHOTO 2
Redundant cattle grazing infrastructure



CLIENT: Redbank Communities

SITE LOCATION: 322 Grose Vale Road, North Richmond PROJECT NO.: 0484202



PHOTO 3 View north-west of the central dam.



View east of the private driveway on-site



CLIENT: Redbank Communities

SITE LOCATION: 322 Grose Vale Road, North Richmond PROJECT NO.: 0484202



PHOTO 5
On-site residential dwelling.



PHOTO 6 Former Orchard and Chicken Coop behind the tine shed.



CLIENT: Redbank Communities

SITE LOCATION: 322 Grose Vale Road, North Richmond PROJECT NO.: 0484202



PHOTO 7 View inside the former chicken coop.



PHOTO 8 View inside the tin shed including ride-on machinery, defunct car, storage of chemicals, fuels and equipment.



CLIENT: Redbank Communities

SITE LOCATION: 322 Grose Vale Road, North Richmond PROJECT NO.: 0484202



PHOTO 9
Observed staining on the inside of the tin shed.



PHOTO 10 Storage of maintenance equipment.



CLIENT: Redbank Communities

SITE LOCATION: 322 Grose Vale Road, North Richmond PROJECT NO.: 0484202



PHOTO 11
Site office and maintenance lay down area for Redbank workers.



PHOTO 12 Stables identified next to the brick shed / garage.



CLIENT: Redbank Communities

SITE LOCATION: 322 Grose Vale Road, North Richmond PROJECT NO.: 0484202



PHOTO 13
Observed fuel dispenser and vent for the UST



Fill / dip point in front of the fuel dispenser



CLIENT: Redbank Communities

SITE LOCATION: 322 Grose Vale Road, North Richmond PROJECT NO.: 0484202



PHOTO 15 View north of the northern most dam showing the site sloping to the north.



PHOTO 16
Storage of equipment outside of the tin shed.



ERM HAS OVER 160 OFFICES ACROSS THE FOLLOWING COUNTRIES AND TERRITORIES WORLDWIDE

Argentina The Netherlands

Australia New Zealand ERM's Sydney Office

Belgium Peru Level 14,

Brazil Poland 207 Kent Street, Sydney, NSW 2000

Canada Portugal T: +61 2 8584 8888

China Romania

www.erm.com

Colombia Senegal

France Singapore

South Africa

Ghana South Korea

Guyana Spain

Hong Kong Switzerland

India Taiwan

Indonesia Tanzania

Ireland Thailand

Italy UAE

Japan UK

Kazakhstan US

Kenya Vietnam

Malaysia

Germany

Mexico

Mozambique